Montrose District





Graffiti Abatement Reports

May 2014

Montrose District

Monthly Graffiti Abatement Reports 2014

Abated	Jan	Feb	Mar	Apr	May	June	July	Aug	Sept	Oct	Nov	Dec	2013 Total
Business Property	66	41	48	71	58								284
Public Property	136	177	167	116	197								793
Trash Dumpsters	3	6	10	4	12								35
Total:	205	224	225	191	267								1,112

Graffiti Abatement Reports Totals 2008 - 2014											
	2008	2009	2010	2011	2012	2013	2014	Totals			
Abated											
Business Property	184	98	144	563	522	467	284	2262			
Public Property	538	771	935	1,802	1,724	1839	793	8402			
Trash Dumpsters	28	40	48	59	114	84	35	408			
Total:	750	909	1,127	2,424	2,360	2,390	1112	11,072			

Improvement District #6

Graffiti Abatement

Before and After Pictures

May 1, 2014

Private Property

1503 Westheimer

before





1544 Westheimer <u>before</u>





Public Property

1200 Hawthorne

before
10808

TOP

DESCRIPTION



before 1400 Hawthorne







1400 Hawthorne





before 4800 Montrose





1003 Banks

before

10812



before 1003 Banks





1003 Banks





before 1003 Banks









before 4512 Montrose









before 4614 Montrose



10819 Total Control of the control o





before 1435 Westheimer





1435 Westheimer

before

10822

White is a second of the content of



before 1201 Westheimer





before 1601 Westheimer





before 1601 Westheimer



1601 Westheimer

before 1001



before 1601 Westheimer





1550 Westheimer





Dumpsters

<u>before</u> 1435 Westheimer after





Improvement District # 6

Graffiti Abatement

Before and After Pictures

May 5, 2014

Private Property





before 4600 Graustark









before 4614 Montrose









before 4510 Graustark





2001 Indiana

before





2001 Indiana





before 2001 Indiana after





Public Property

before





4600 Graustark <u>before</u>









before 4600 Graustark









before 4600 Graustark










after

before 4530 Graustark







pefore 4530 Graustark









before 4200 Woodhead





before 4200 Mandell after





before 1600 Richmond







4200 Mandell





before 1600 Richmond





a Acres

1600 Richmond





pefore 1600 Richmond









before 1600 Richmond



10858

1618 Westheimer

before





1900 Waugh **before**







600 Peden





Dumpsters

Indiana at S Shepherd

before

10862

A CONTROLLED TO THE STATE OF THE STATE OF



before 2001 Indiana





0.00

Improvement District # 6

Graffiti Abatement

Before and After Pictures

May 8, 2014

Private Property

1400-1500 Richmond





1400-1500 Richmond





1400-1500 Richmond





1400-1500 Richmond







1400-1500 Richmond





before 1400-1500 Richmond







Public Property

Mandell at Westheimer





1200 Westheimer

after





1200 Westheimer





before 1200 Westheimer



10873

Commonwealth at Westheimer





before 1300 Westheimer





after

1700 Westheimer

before

10876



before 1700 Westheimer







1700 Westheimer

before after





before 4200 Woodhead







1801 Woodhead

before

after





before 4201 Woodhead

after





4200 Woodhead

before

10882

GG/00/2014



before 1700 Richmond





after

before

10884

Output



after

before 1423 Richmond



10885 10885

before

10886



efore 1423 Richmond





10888

before

Before Image Not Available



before

1417 Richmond

after

10889

Before Image Not Available



4200 Woodhead

before





4200 Woodhead **before**







4800 Dunlavy

before

10892



4500 Dunlavy





after

4500 Dunlavy





before 4200 Mandell





4200 Mandell

before

10896

| 10896 | 10896 | 10896 | 10896 | 10896 | 10896 | 10896 | 10896 | 10896 | 10896 | 10896 | 10896 | 10896 | 10896 | 10896 | 10896 | 10896 | 10896 | 10896 | 10896 | 10896 | 10896 | 10896 | 10896 | 10896 | 10896 | 10896 | 10896 | 10896 | 10896 | 10896 | 10896 | 10896 | 10896 | 10896 | 10896 | 10896 | 10896 | 10896 | 10896 | 10896 | 10896 | 10896 | 10896 | 10896 | 10896 | 10896 | 10896 | 10896 | 10896 | 10896 | 10896 | 10896 | 10896 | 10896 | 10896 | 10896 | 10896 | 10896 | 10896 | 10896 | 10896 | 10896 | 10896 | 10896 | 10896 | 10896 | 10896 | 10896 | 10896 | 10896 | 10896 | 10896 | 10896 | 10896 | 10896 | 10896 | 10896 | 10896 | 10896 | 10896 | 10896 | 10896 | 10896 | 10896 | 10896 | 10896 | 10896 | 10896 | 10896 | 10896 | 10896 | 10896 | 10896 | 10896 | 10896 | 10896 | 10896 | 10896 | 10896 | 10896 | 10896 | 10896 | 10896 | 10896 | 10896 | 10896 | 10896 | 10896 | 10896 | 10896 | 10896 | 10896 | 10896 | 10896 | 10896 | 10896 | 10896 | 10896 | 10896 | 10896 | 10896 | 10896 | 10896 | 10896 | 10896 | 10896 | 10896 | 10896 | 10896 | 10896 | 10896 | 10896 | 10896 | 10896 | 10896 | 10896 | 10896 | 10896 | 10896 | 10896 | 10896 | 10896 | 10896 | 10896 | 10896 | 10896 | 10896 | 10896 | 10896 | 10896 | 10896 | 10896 | 10896 | 10896 | 10896 | 10896 | 10896 | 10896 | 10896 | 10896 | 10896 | 10896 | 10896 | 10896 | 10896 | 10896 | 10896 | 10896 | 10896 | 10896 | 10896 | 10896 | 10896 | 10896 | 10896 | 10896 | 10896 | 10896 | 10896 | 10896 | 10896 | 10896 | 10896 | 10896 | 10896 | 10896 | 10896 | 10896 | 10896 | 10896 | 10896 | 10896 | 10896 | 10896 | 10896 | 10896 | 10896 | 10896 | 10896 | 10896 | 10896 | 10896 | 10896 | 10896 | 10896 | 10896 | 10896 | 10896 | 10896 | 10896 | 10896 | 10896 | 10896 | 10896 | 10896 | 10896 | 10896 | 10896 | 10896 | 10896 | 10896 | 10896 | 10896 | 10896 | 10896 | 10896 | 10896 | 10896 | 10896 | 10896 | 10896 | 10896 | 10896 | 10896 | 10896 | 10896 | 10896 | 10896 | 10896 | 10896 | 10896 | 10896 | 10896 | 10896 | 10896 | 10896 | 10896 | 10896 | 10896 | 10896 | 10896 | 10896 | 10896



before Richmond at Mandell







400 Westheimer





before 400 Westheimer







before 400 Westheimer





Improvement District # 6

Graffiti Abatement

Before and After Pictures

May 12, 2014

Private Property

1641 Westheimer





before 1637 Westheimer





1637 Westheimer





before 1637 Westheimer





after

<u>before</u> 1544 Westheimer after





Public Property

Montrose at Westheimer





Montrose at Westheimer





after

Montrose at Westheimer

before

10908

With the second of the second



Montrose at Westheimer






after

Montrose at Westheimer





Montrose at Westheimer







Montrose at Westheimer





before 3300 Mandell





.....

3300 Mandell

before

10914



before 1625 Westheimer



10915 1625 9448 1625

Defore

10916

PARK WHILE SHOPPING ONLY
UNAUTHORIZED VEHICLES
WILL BE TOWED AT
OWNER'S OR OPERATOR'S

EXPENSE



before 1544 Westhiemer





after before





1600 Richmond <u>before</u>







before

10920

1000

1000



before 1600 Richmond





before





1600 Richmond after <u>before</u>









before 1600 Richmond









before 1600 Richmond





before 10928



Dumpsters

before
10929



Improvement District # 6

Graffiti Abatement

Before and After Pictures

May 15, 2014

Private Property



before 1435 Westheimer









before 1639 Westheimer










1639 Westheimer









before 1657 Westheimer









efore 1657 Westheimer

after









before 1641 Westheimer







before 1641 Westheimer



before 1601 Richmond









before 1400 Richmond









before 1735 Westheimer





before 1735 Westheimer





Public Property





before 1411 Richmond







before 10951

10952



before 1411 Richmond



before 10953



before 1300 Richmond







before 1300 Richmond





Dumpsters





before 1660 Westheimer





Improvement District #6

Graffiti Abatement

Before and After Pictures

May 19, 2014

Private Property

3314 Taft

DESERVED PARKING ALL OTHERS WILL BE TOWED AT OWNERS EXPENSE



before 3314 Taft after



No After Image Available before 3314 Taft





before 3314 Taft









before 3305 Commonwealth





Public Property

400 Lovett

before

10965

STOP



ore 3400 Burlington







before 3314 Taft





before 3314 Taft





301 Alabama

before





301 Alabama







301 Alabama

before 10971



before 1000 Richmond





before 10973







before

10975

White is a second of the content of







before 10977



















before





1003 Montrose <u>before</u>







before
10983











nefore 1900 Commonwealth





before 1400 Welch





before 1900 Commonwealth





3305 Commonwealth

before

10989



before 3315 Graustark





3315 Graustark





before 3315 Graustark





3330 Graustark





Dumpsters

1637 Westheimer

before





after

1953 Montrose <u>before</u>





Improvement District # 6

Graffiti Abatement

Before and After Pictures

May 22, 2014

Private Property

603 W Gray





before 603 W Gray after





603 W Gray

before







before 513 W Gray

after





Public Property

1700 Montrose





before 1700 Montrose





1500 Stanford

before

11002

FERENCE OF THE STATE OF THE S



after

before 1500 Stanford





1500 Stanford

before

11004

150

105/22/2014



before 1500 Stanford





1500 Stanford

before after





600 W Gray <u>before</u>







500 W Gray





before 500 W Gray





1000 Westheimer

before

11010



before 1000 Westheimer





1200 Westheimer





before 4212 Graustark





2300 Montrose





before 400 W Main





920 Alabama





before 920 Alabama





4200 Greeley





before 4200 Greeley





4200 Greeley

before







before 4200 Greeley

after





Improvement District # 6

Graffiti Abatement

Before and After Pictures


May 27, 2014

Private Property

3700 Roseland

before





3700 Roseland <u>before</u>







4000 Montrose

before after





after

06/27/2014

4300 Mandell



Public Property

1000 Bomar





before 1800 Grant





900 Willard





before 1000 Willard





1900 Montrose

before 1900 Montrose



1800 Montrose





after

1800 Montrose

before after





2400 Montrose







2600 Waugh

before





2600 Waugh

after





1900 Waugh





1900 Waugh <u>before</u>





1900 Waugh





before 1900 Waugh





2300 Yupon

before 11040



before 3700 Montrose







3700 Roseland

before

11042



before 900 Marshall







Dumpsters

600 W Alabama

before

11044

Waste Connections
of Texas
Countries to the Following
281-4-46-0239



before 3700 Roseland



11045

WASTE MANAGEMENT
713-686-6666

WWW.WM.COM

Improvement District #6

Graffiti Abatement

Before and After Pictures

May 29, 2014

Private Property

400 Westheimer





before 1535 Peden





ore 3300 Roseland





Public Property

2700 Taft





before 2700 Taft





400 Westheimer

before





400 Westheimer **before**







400 Westheimer





before 800 Richmond





3500 Dunlavy





before 3500 Dunlavy





3800 McDuffie





efore 2000 Richmond



Richmond after



2000 Richmond





2000 Richmond





3607 S Shepherd





before 3607 S Shepherd





2000 Richmond

before

11063



before 1900 Richmond



Richmond after

1900 Richmond





4300 Yupon



before 11066 uthorized **Vehicles** Only

2700 Commonwealth

before

11067



before 1500 California





2700 Commonwealth





before 900 Lovett





Dumpsters

4300 Mandell

before

11071

White is a second of the content of



before 1700 Commonwealth





