### Montrose District





**Graffiti Abatement Reports** 

February 2013

#### **Montrose District**

### Monthly Graffiti Abatement Reports 2013

Abated	Jan	Feb	Mar	Apr	May	June	July	Aug	Sept	Oct	Nov	Dec	2013 Total
Business Property	61	39											100
Public Property	145	102											247
Trash Dumpsters	6	3											9
Total:	212	144											356

Graffiti Abatement Reports Totals 2008 - 2013										
	2008	2009	2010	2011	2012	2013	Totals			
Abated										
Business Property	184	98	144	563	522	100	1611			
Public Property	538	771	935	1,802	1,724	247	6017			
Trash Dumpsters	28	40	48	59	114	9	298			
Total:	750	909	1,127	2,424	2,360	356	7,926			

### Improvement District # 6

Graffiti Abatement

**Before and After Pictures** 

**February 4, 2013** 

# Private Property

before 400 Westheimer after





# **Public Property**

#### 3900 Roseland





before 300 Westheimer after





**400** Westheimer

before 7786



before 400 Westheimer after





**400 Westheimer** 

before 7788




<u>before</u> 2900 Taft after









before 415 Fairview after









before 500 Fairveiw after










800 Fairvew





after





before 700 Fairview after





400 Hawthorne





2400 Morgan **before** 









before 300 Fargo



after

### Improvement District #6


Graffiti Abatement

**Before and After Pictures** 

**February 6, 2013** 

# Private Property

920 Richmond





before 4200 Hazard after





# **Public Property**

700 Hyde Park

before 7804







4202 Stanford









800 Woodrow





before 900 Richmond after





4200 Roseland

7810 **4200 R** 




before 920 Richmond after





#### 3500 Yoakum





before 1100 Harold after





3504 Yoakum





before 1100 Harold after





3300 Whitney





before 503 Lovett after





500 Lovett









### Improvement District #6

Graffiti Abatement

**Before and After Pictures** 

**February 11, 2013** 

# **Public Property**

3600 Mandell





before 1500 Harold after





3400 Mandell

before

7822

STOP



1900 Vermont





**1800 Morse** 





before 1511 Fairview





after

2200 Van Buren





2100 Van Buren





before 3300 Taft











1700 Kipling

before








3500 Woodhead

after





#### 1700 Harold





before 1900 Indiana after





**2000 Park** 





before 1900 Waugh after





**1900 Waugh** 





before 1900 Waugh after





**2000 Park** 





### Improvement District # 6

Graffiti Abatement

**Before and After Pictures** 

**February 14, 2013** 

## Private Property

#### 1425 Westheimer

before after






before 1407 Hawthorne





319 Westheimer





before 3209 Montrose after





## **Public Property**

1300 Westheimer

before

after





before 3300 Whitney






3300 Whitney





ore 600 Westheimer





**534** Westheimer

before

7847



before 3100 Montrose after





2710 Montrose





700 Hawthorne





908 Hawthorne





before 908 Hawthorne after





1635 Marshall





before 1800 Alabama





## Dumpsters

#### 1425 Westheimer











before 534 Westheimer after





### Improvement District #6

Graffiti Abatement

**Before and After Pictures** 

**February 18, 2013** 

## Private Property

# before 3219 Yoakum after





before 530 Stanford after





## **Public Property**

800 Pacific





before 510 Fairview after





415 Fairview





before 530 Stanford after





before 100 Lovett after





before 100 Lovett after





#### 515 Westheimer





before 3400 Mulberry





1500 Harold





before 3400 Mulberry





#### 1500 Harold





before 2610 Waugh





**2610** Waugh





1400 Missouri





**2600 Waugh** 





before 1400 Missouri







before 1324 Missouri





### Improvement District # 6

Graffiti Abatement

**Before and After Pictures** 

**February 21, 2013** 

## Private Property

#### before 1400 Hawthorne

after





before 4500 Montrose





2095 Alabama

before

7879

White is a second of the content of t



before 1841 Richmond after





#### **4500 Montrose**

after before





**4500 Montrose** after **before** 





## **Public Property**

2500 Stanford

before

7883

STOP

4-WAY



before 1500 Harold





1500 Alabama





4200 Grausstark





#### 4200 Mt. Vernon

before 7887







1100 Richmond







3812 McDuffie





before 4316 Woodhead





4319 Woodhead





before 1857 Richmond





#### **4500 Montrose**





before 3314 Taft after





### Improvement District # 6

Graffiti Abatement

**Before and After Pictures** 

**February 25, 2013** 

# Private Property

. 8811 Westheimer





before 3320 Montrose after





3209 Montrose

before

7897



before 3205 Montrose after





**4401 Montrose** 





before 516 Westheimer after





before 516 Westheimer after





# **Public Property**

before 900 Oakley after





before 4400 Montrose





3400 Audubon





before 516 Westheimer











### Improvement District # 6

Graffiti Abatement

**Before and After Pictures** 

**February 28, 2013** 

# Private Property

#### 1425 Hawthorne





before 1425 Hawthorne

































before 1609 Westheimer









1613 Westheimer









before 3312 Grausstark after














before 1315 Westheimer





# **Public Property**

3315 Grausstark





3311 Grausstark





before 300 Hawthorne after



